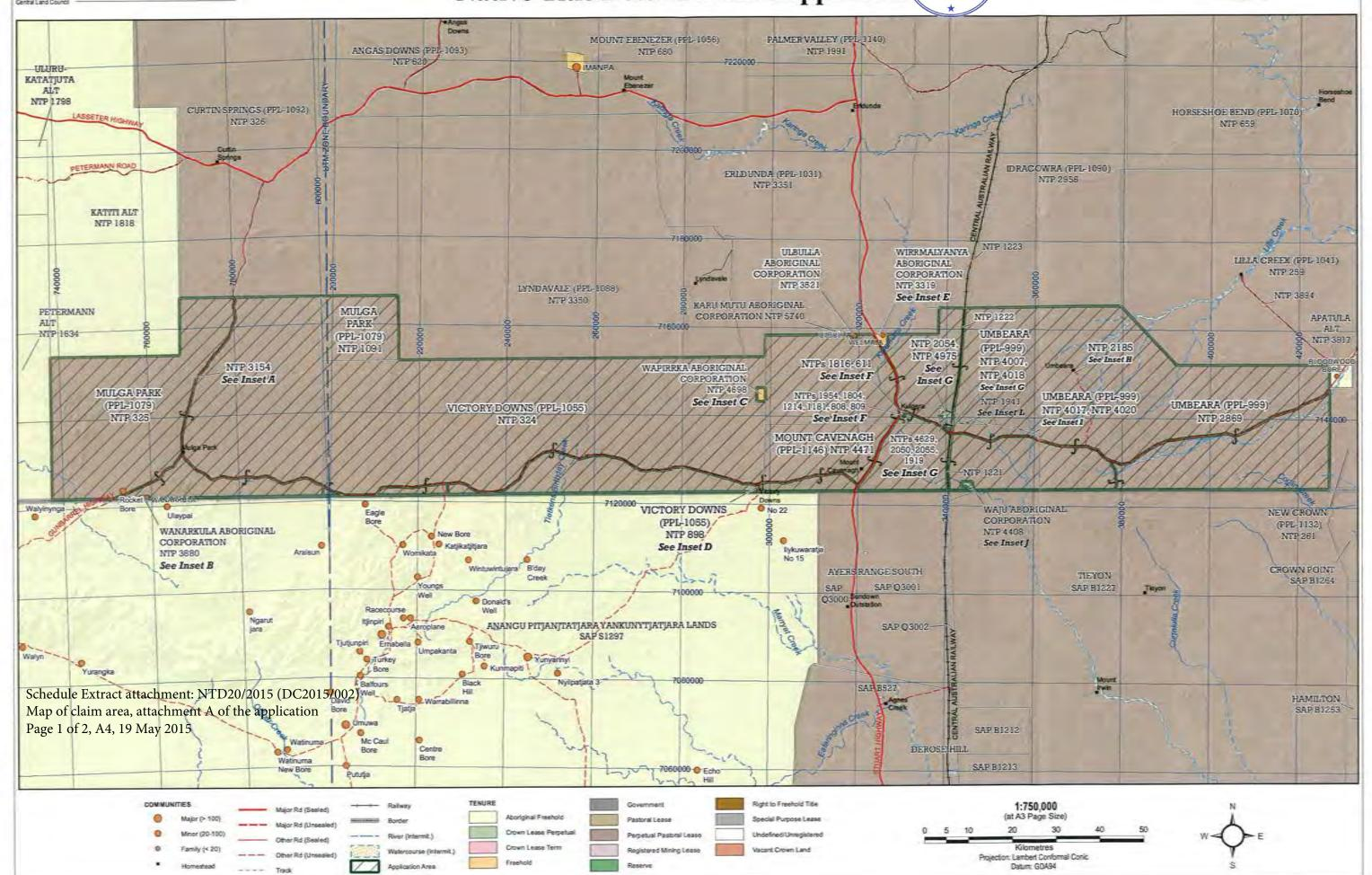
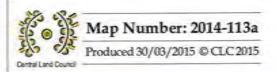
Victory Downs, Umbeara, Mulga Park and Mt Care PLS Native Title Determination Application

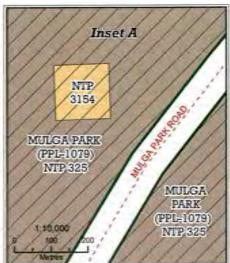
DATA SOURCES: This map incorporates data which is © Commonwealth of Australia Geoscience Australia 2006 [homesteads, landmarks]; DLPE, NT Govt [cadastre dated November 2014, Aboriginal communities, mads, railway]; DENR, SA Govt [cadastre dated July 2019].

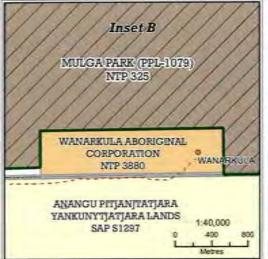


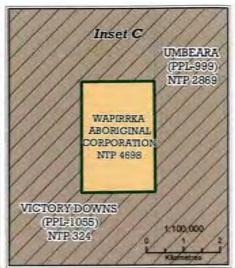


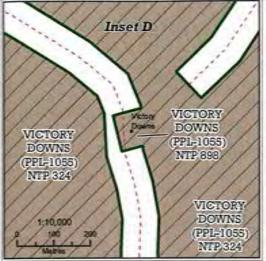
Victory Downs, Umbeara, Mulga Park and Mt Care PPLs
Native Title Determination Application

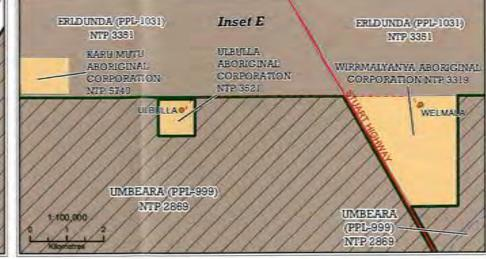
Scale stated on inset (at A3 Page Size) Projection Lambert Conformal Conic Datum: GDA94 DATA SOURCES: This map incorporates data which is 0 Commonwealth of Australia, Geoscience Australia 2006 (homesteads, landmarks); DLPE, NT Govt (cadastre dated November 2014, Aboriginal communities, mods, naivery); DENR, SA Govt (cadastre dated July 2010).








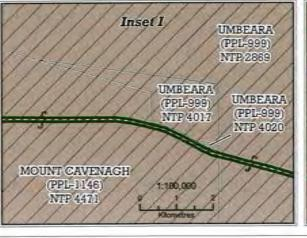


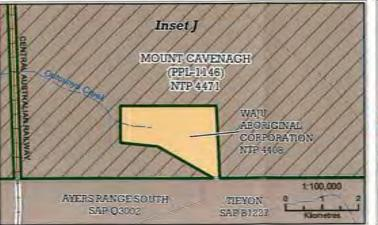


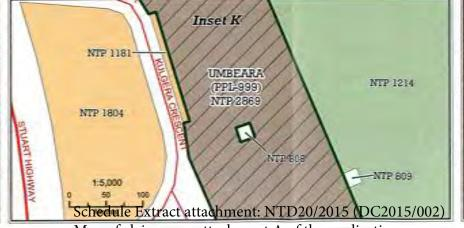














Map of claim area, attachment A of the application Page 2 of 2, A4, 19 May 2015